



## **Next Gen Location Services**

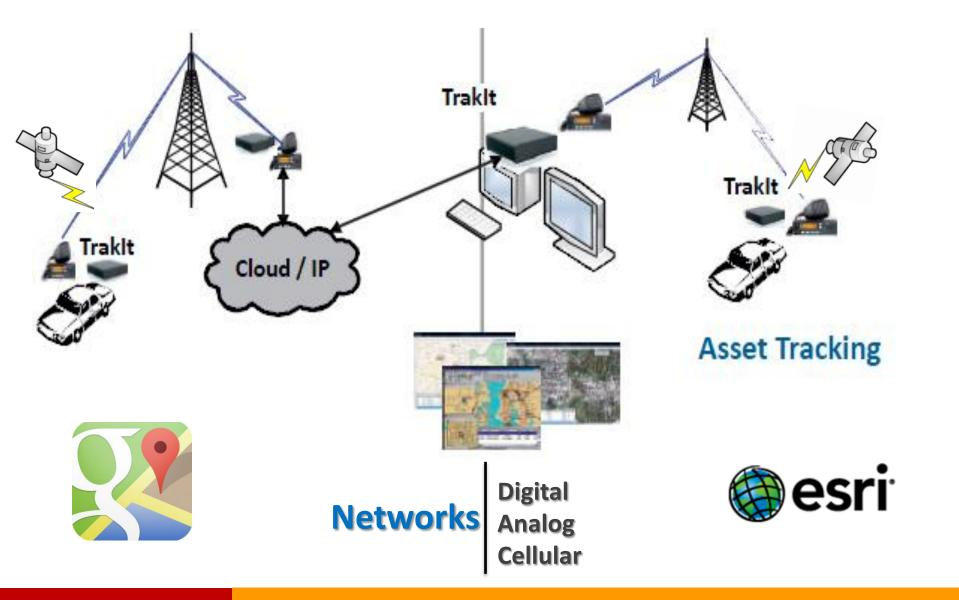
## **Industry Leadership in Asset Tracking**



#### WHAT DOES TRAKIT OFFER?

### **Unparalleled Asset Tracking Technology**

Realtime Visual Intelligence for Your Mission Critical Operations



### What can be Tracked?

#### Mobile Assets

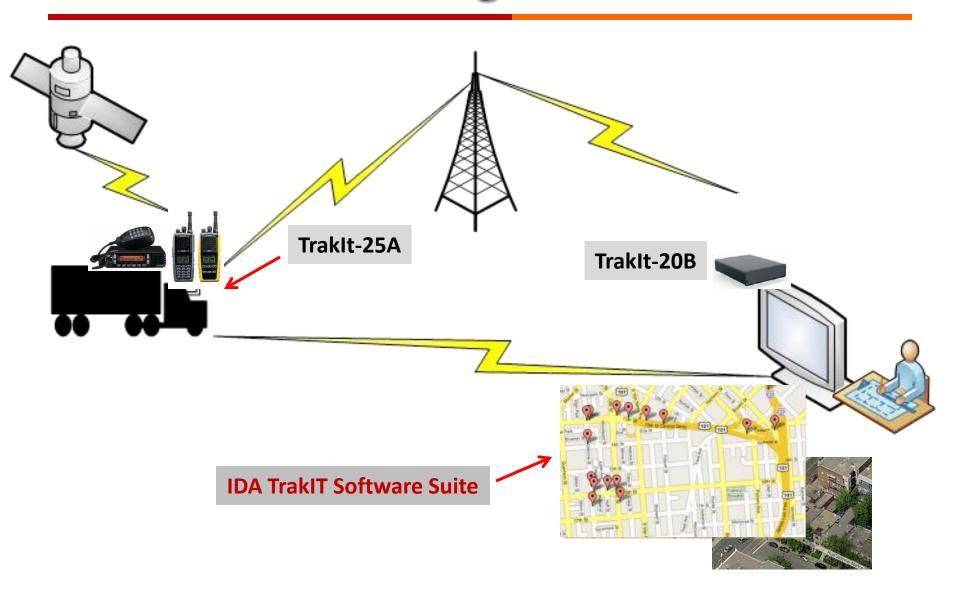
- Digital / Analog Radios
- Public Safety Personnel & Vehicles
  - Law Enforcement Personnel, First Responders
- Transit / Transportation School Bus, City Bus
- Commercial / Service Vehicles

#### Immobile Assets

- Network Devices
- Expensive Equipment
- Geostationary Machinery

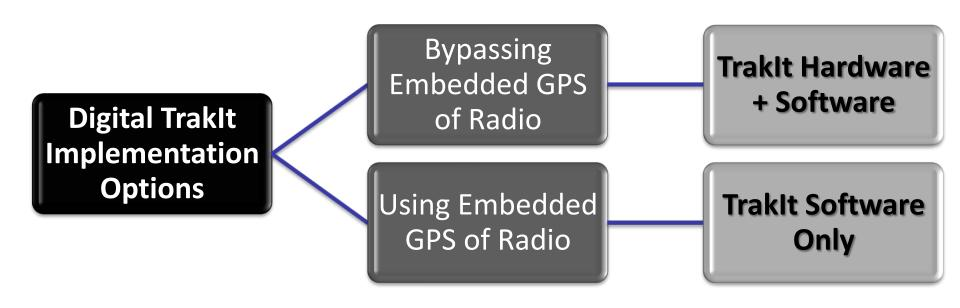
#### **IMPLEMENTATION MODELS**

## **For Analog Network**

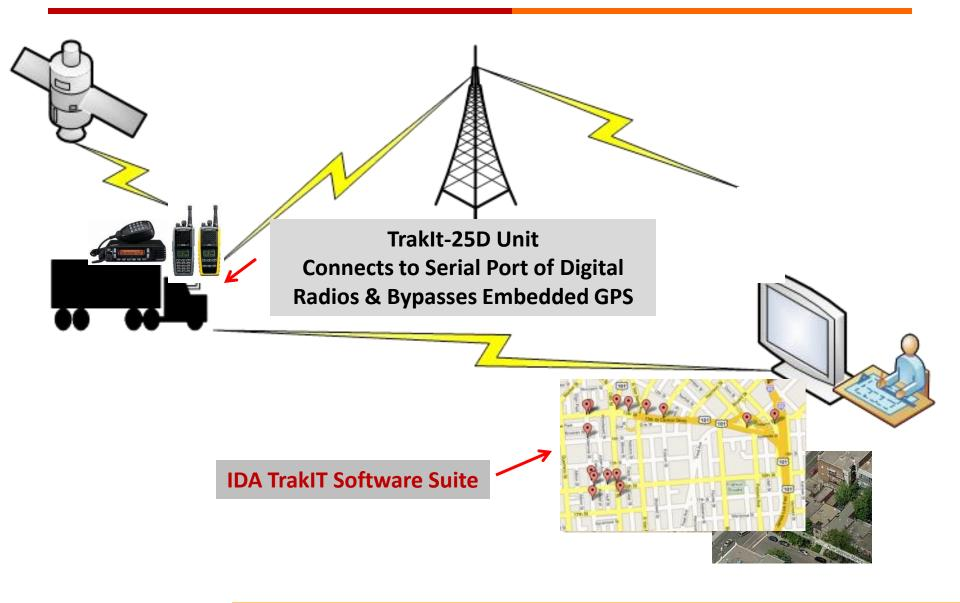


## For Digital Network Infrastructure

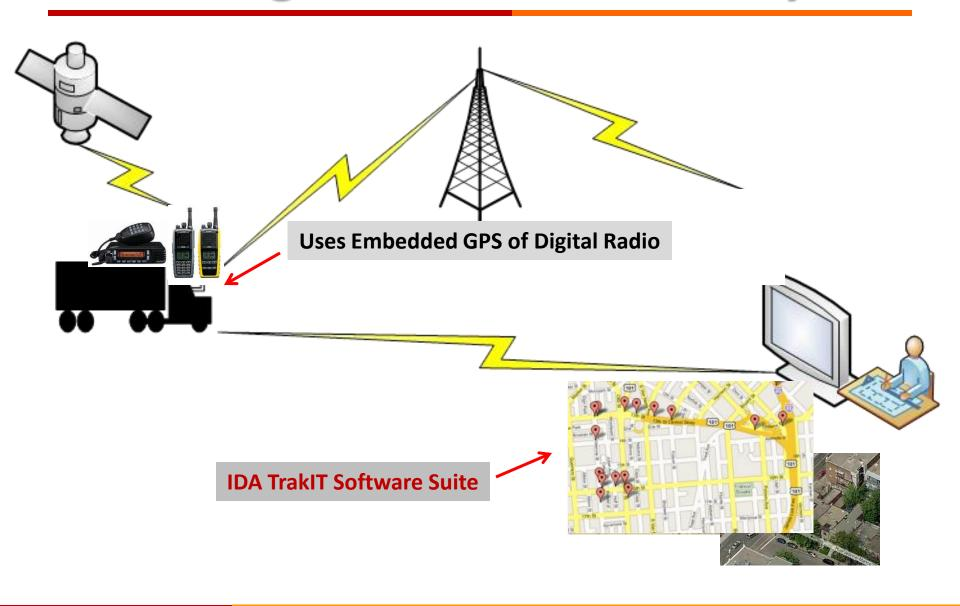
#### With & Without TrakIt Hardware Device



## **Using TrakIt Hardware + TrakIt Software**



## **Using TrakIt Software Only**



#### CHALLENGES OF DIGITAL NETWORK

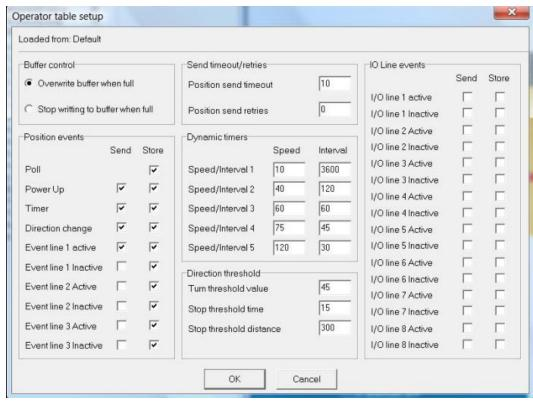
## **Traffic Congestion**

- Large Number of Connected Mobiles,
   Handhelds and Network Devices
- Overwhelming Growth of Data Traffic
- Constant conflict of Voice VS Data traffic
- Spewing Embedded GPS Data
- Multi-site Network Load
- Data encroaching mission-critical Voice communication

#### TRAKIT AS A NETWORK OPTIMIZER

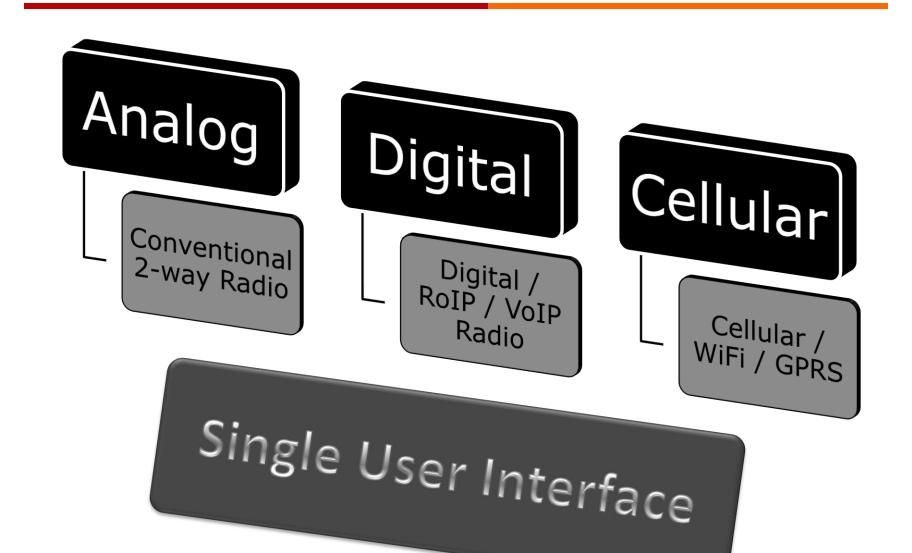
## **Selective Geolocation Data Transfer**

- Offloads GPS / Tracking Data to TrakIt Unit
- Transmits Data ONLY based on Selected & Programmable Parameters
  - Speed
  - Headings
  - Distance Travelled
  - Critical Even Triggers
  - Manual Triggers

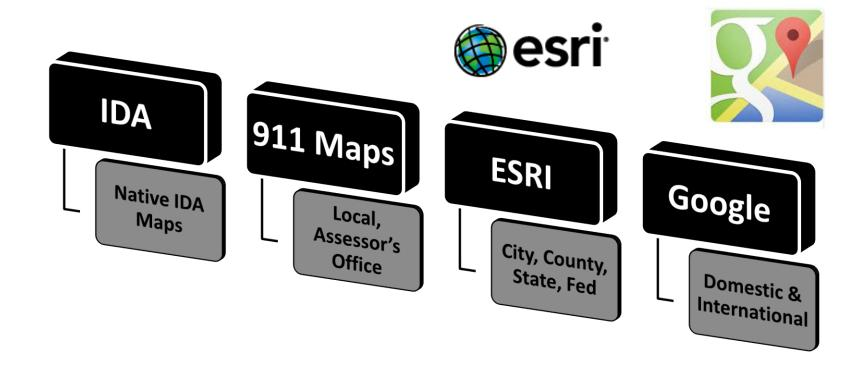


#### **POWER OF CHOICE**

## **Choice of Network**



## **Choice of Mapping Technologies**



## **Choice of Industry Verticals**













Law Enforcement

Public Works

Business & Industry

Local & State Government

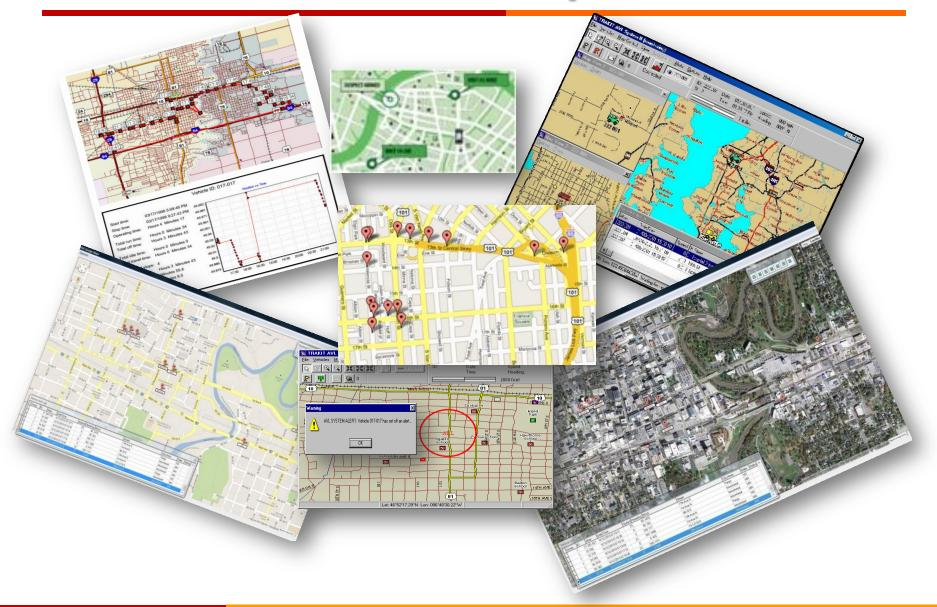
**Emergency Management** 

Private & Public Utilities

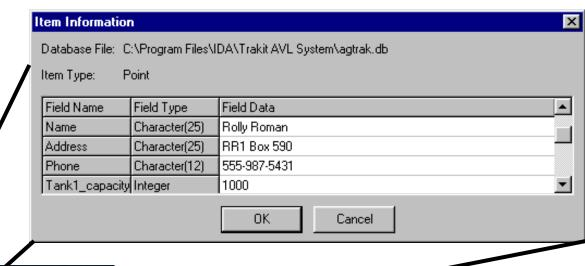
Healthcare & Insurance

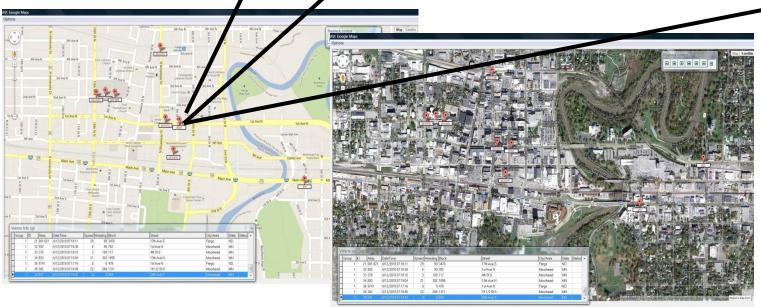
Transportation & Logistics

# **Choice of Reports**

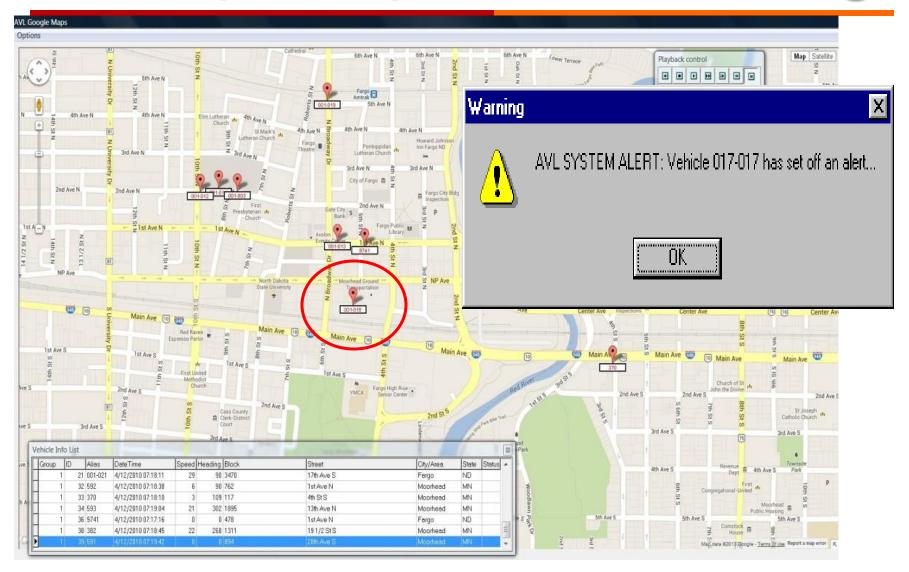


## Reports – Realtime Tracking





# **Alerts / Zone / Perimeter Fencing**

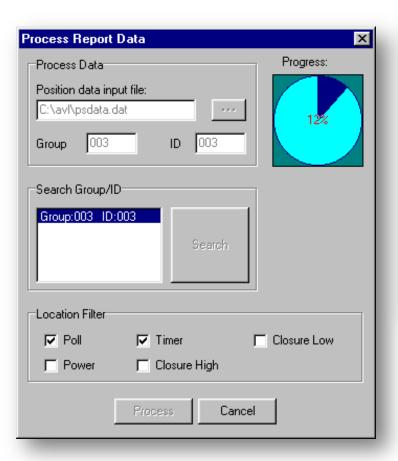


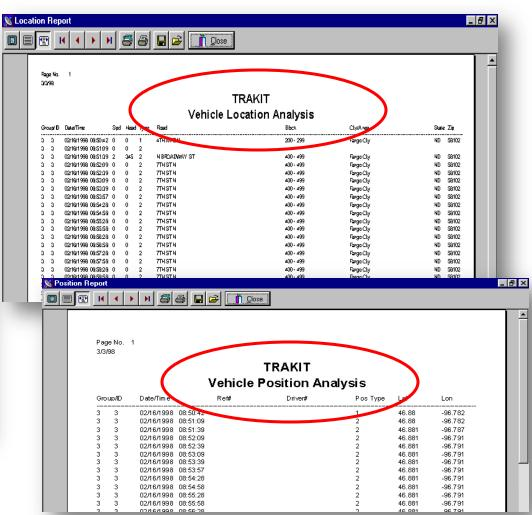
## **Realtime Data Capture**

- Vehicle ID
- Longitude / Latitude
- Date / Time
- Record Type
- Driver Name
- User reference number
- Speed / Heading
- Road, Address, City, State, Zip

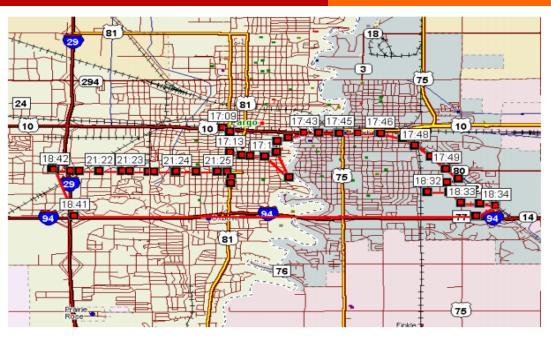


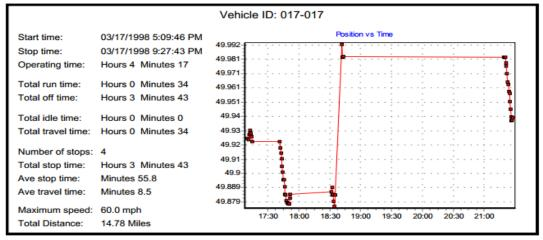
## **Location Analysis**



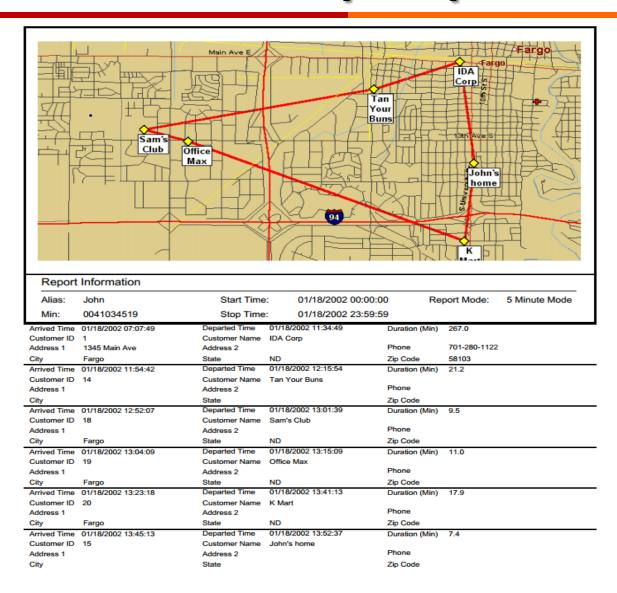


## Reports – Daily Activity Report





## Start – Stop Report

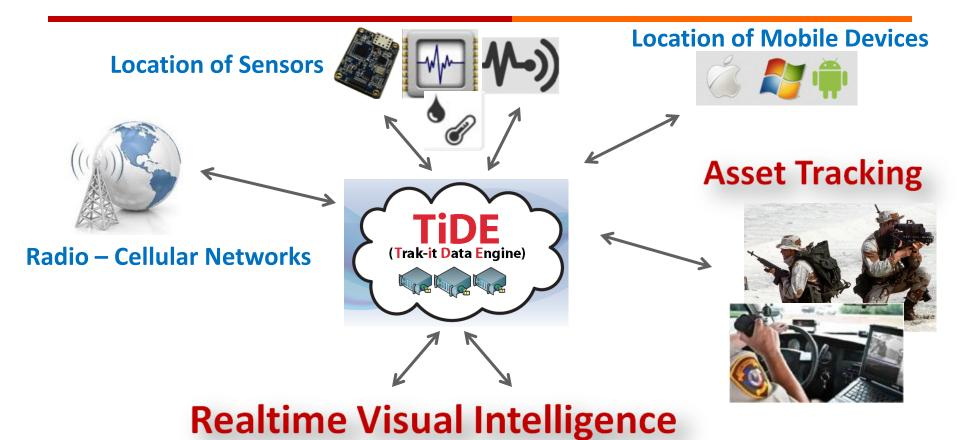


# TRUE TEST OF RELATIONSHIP ABILITY TO CUSTOMIZE

# **Custom Reports**



### **Customized Location Services**



**TrakIt Technology** 





## 36+ Years of Commitment Continues .....



www.idaco.com